Volcanism

Snake River Plain – Yellowstone


By Scott Hughes, Idaho State University

- Miocene to Quaternary Track of Rhyolitic Volcanism
- Late Pliocene to Quaternary Plains-Style Volcanism (mixed rhyolitic, intermediate, and basaltic volcanism)



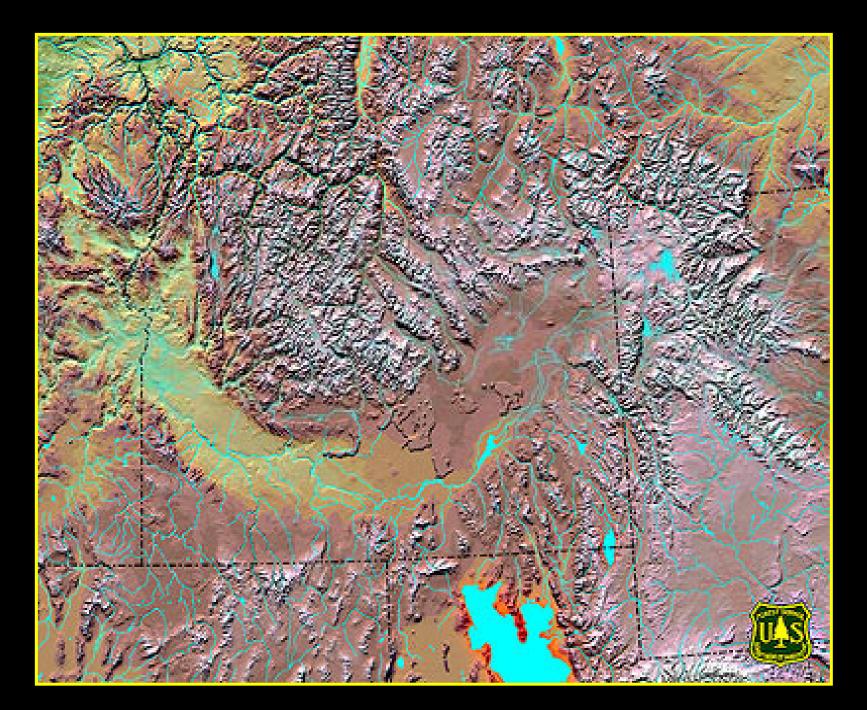




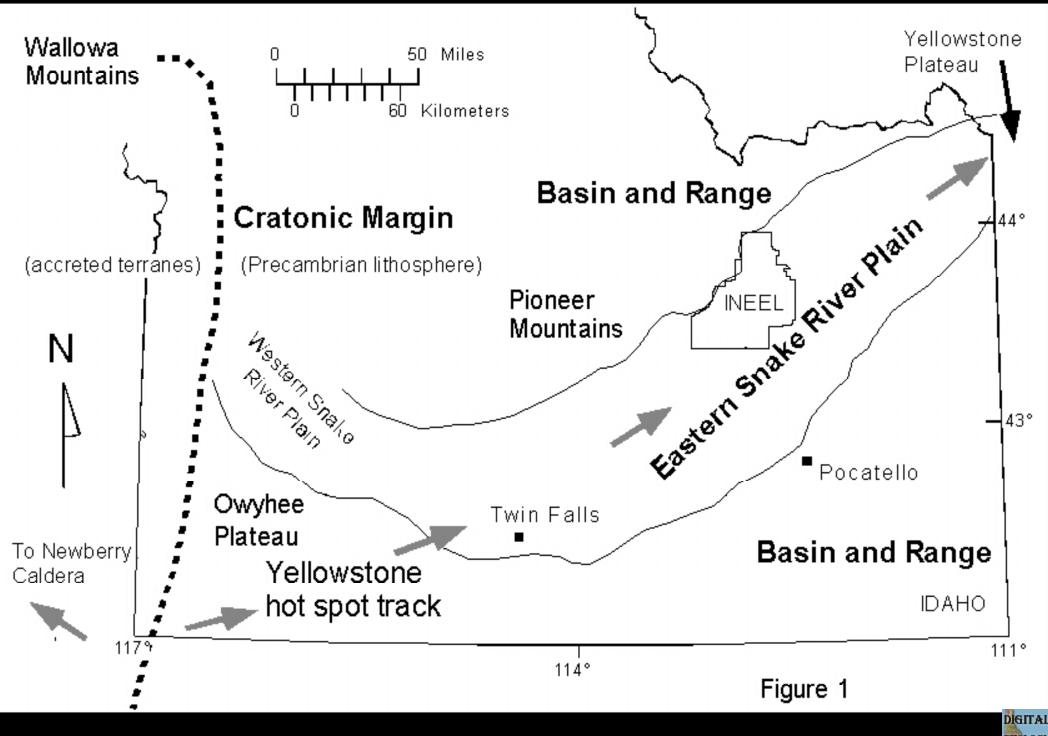


DIGITAL GEOLOGY OF IDAHO

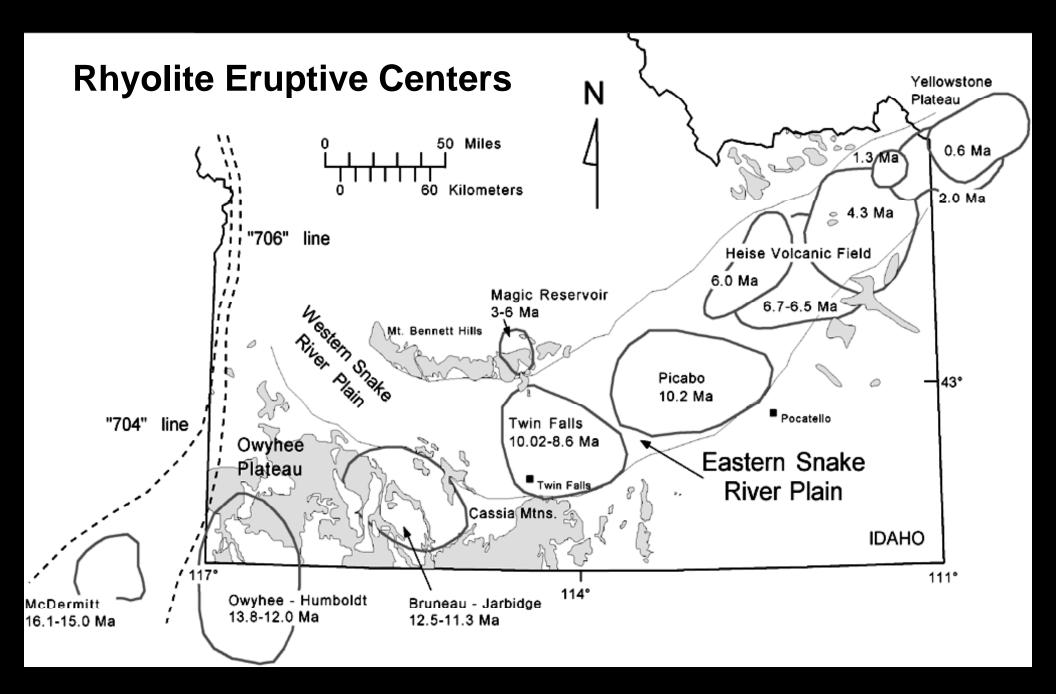
Snake River Plain Volcanic Province







DIGITAL GEOLOGY OF IDAHO







Basalt flows in Bruneau River Canyon. Bill Bonnichsen with hat in lower left.



Snake River Plain ignimbrite, Cassia Mountains. White beds at base are fallout ash. Black glassy vitrophyre forms base of ignimbrite. Welding is densest in middle of ash flow.

OF

IDAHO




Dense welding in rhyolite ignimbrite, Cassia Mountains





Stack of ignimbrites, Cassia Mountains





IDAHO

Intra-caldera ash surge deposits within the Heise Caldera. Picture taken at Juniper boat launch area, Ririe Reservoir







Exposure of unwelded base and welded upper part of Mesa Falls tuff (1.2 Ma) north of Ashton





Unwelded base and slightly welded upper part of Mesa Falls tuff, north of Ashton



Grand Canyon of the Yellowstone River



Columnar basalt in Yellowstone River canyon



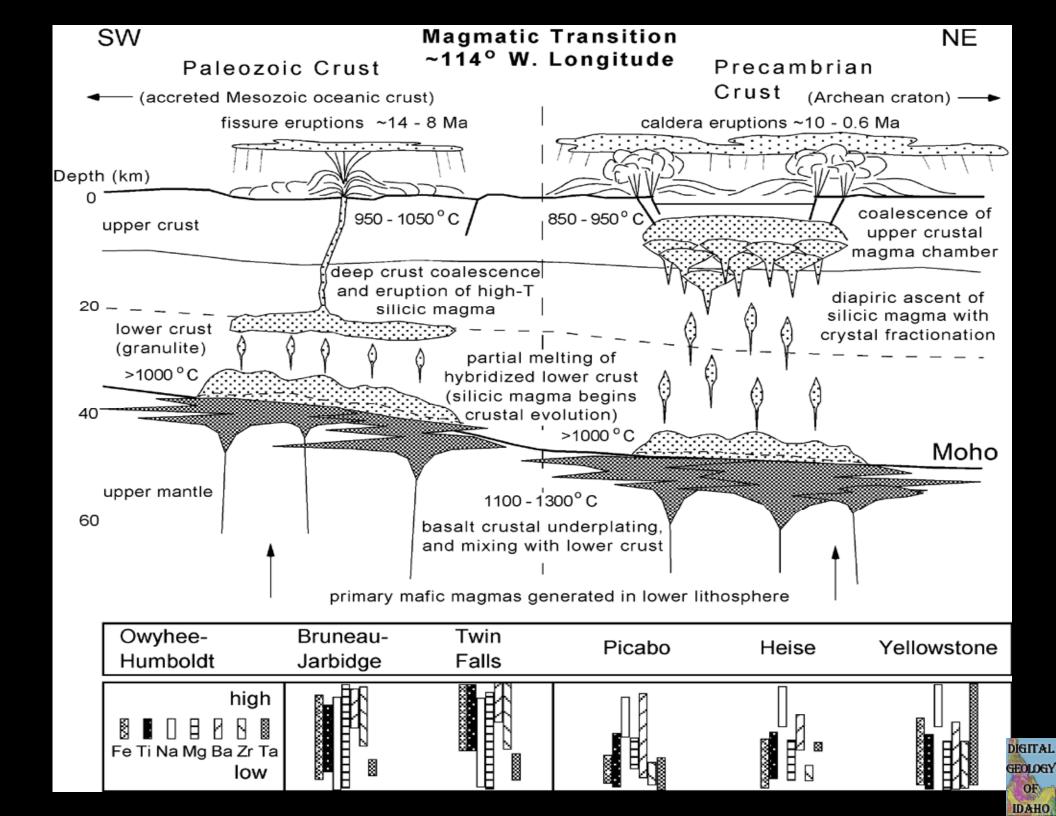
Old Faithful








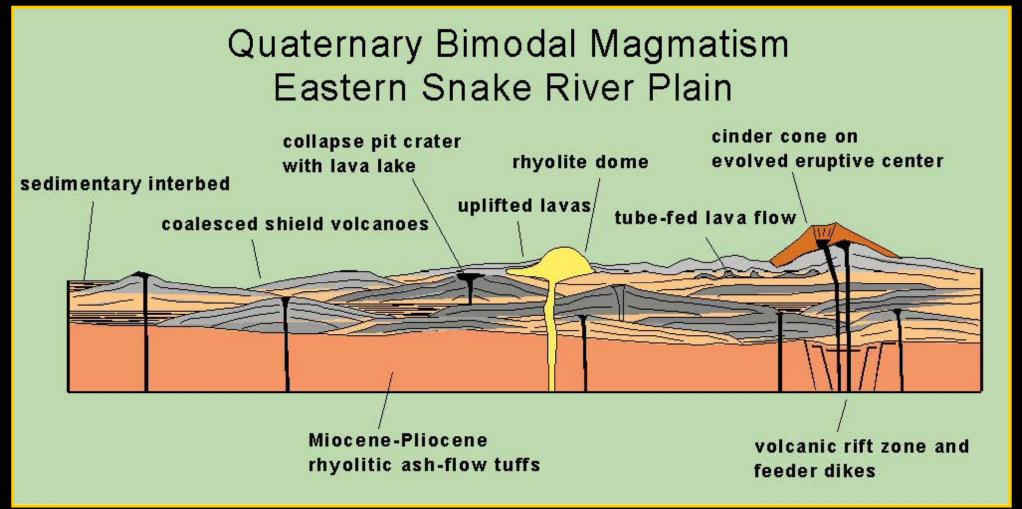






ESRP basaltic magmatism

- → thousands of lava flows
- → hundreds of small, coalescent shields
- -> eruption of small batches of low-viscosity magma









Big Southern Butte, a composite rhyolite dome






East and Middle Buttes on Snake River Plain








A tuff ring on the Snake River Plain



Kings Bowle lava lake, Snake River Plain



Deflated basalt lava lake, Snake River Plain




ESRP Volcanism

- Table Legs Butte Shield Volcano (~200 ka)





Quaking Aspen Butte

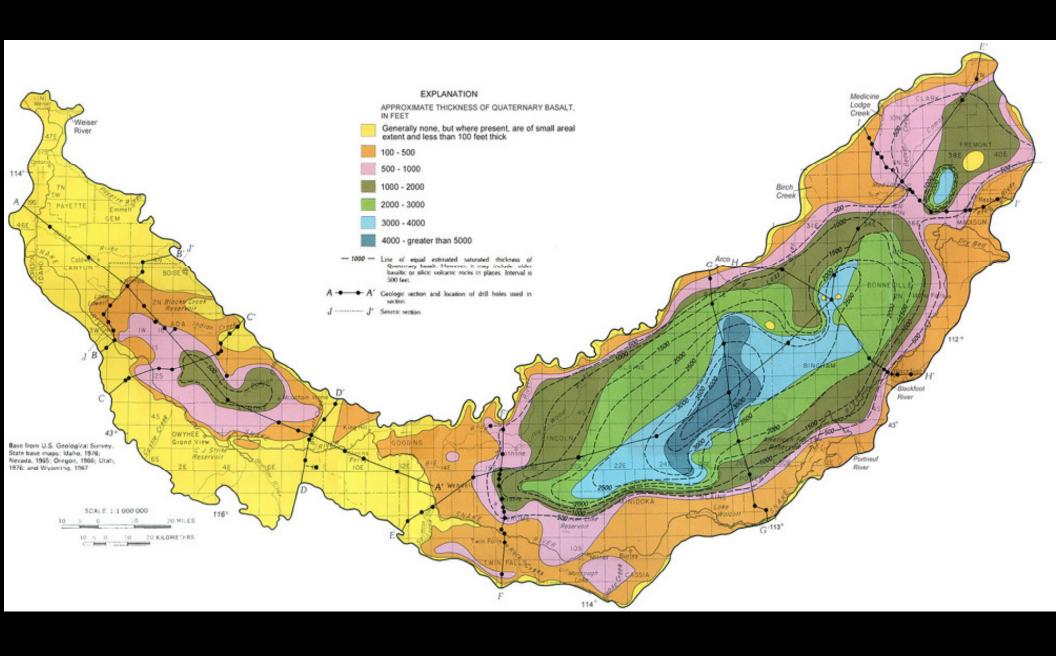




Quaking Aspen Butte



Quaking Aspen Butte and Big Southern Butte



Thickness of Quaternary Basalt, Snake River Plain, from Whitehead, USGS






























Menan
Buttes,
Snake
River
Plain

